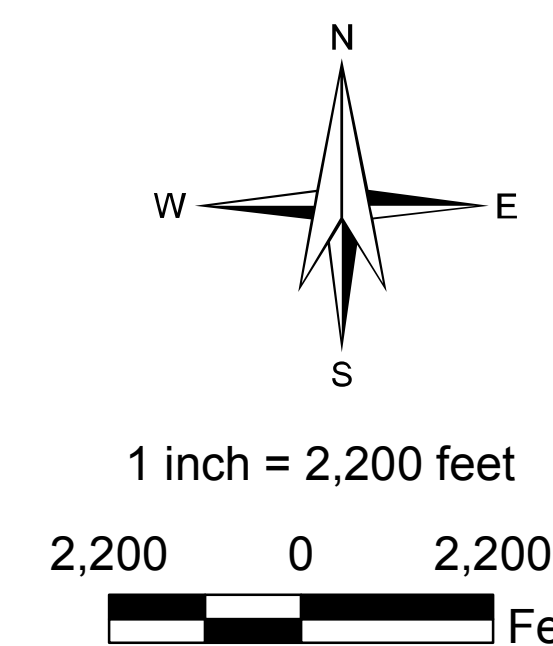
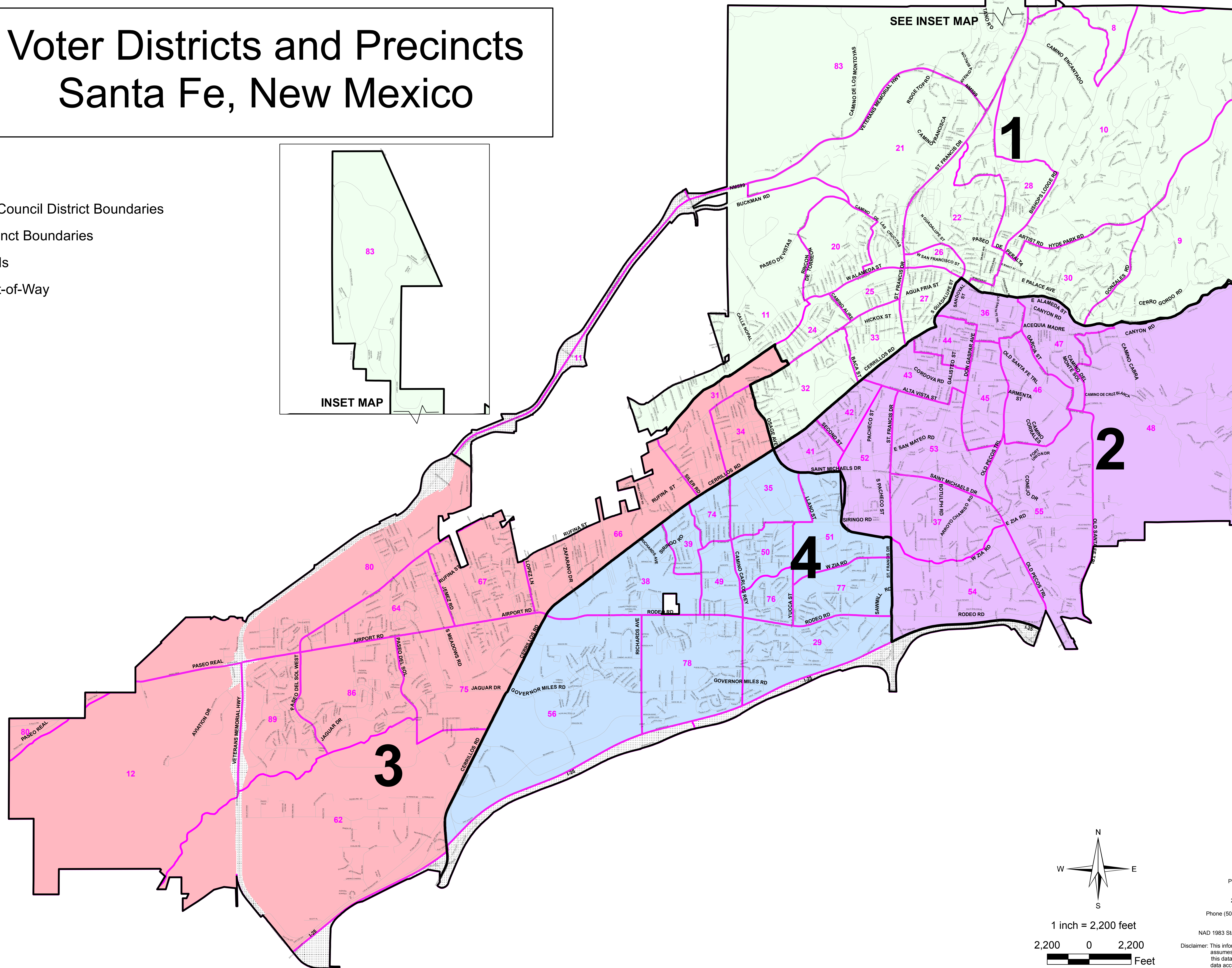
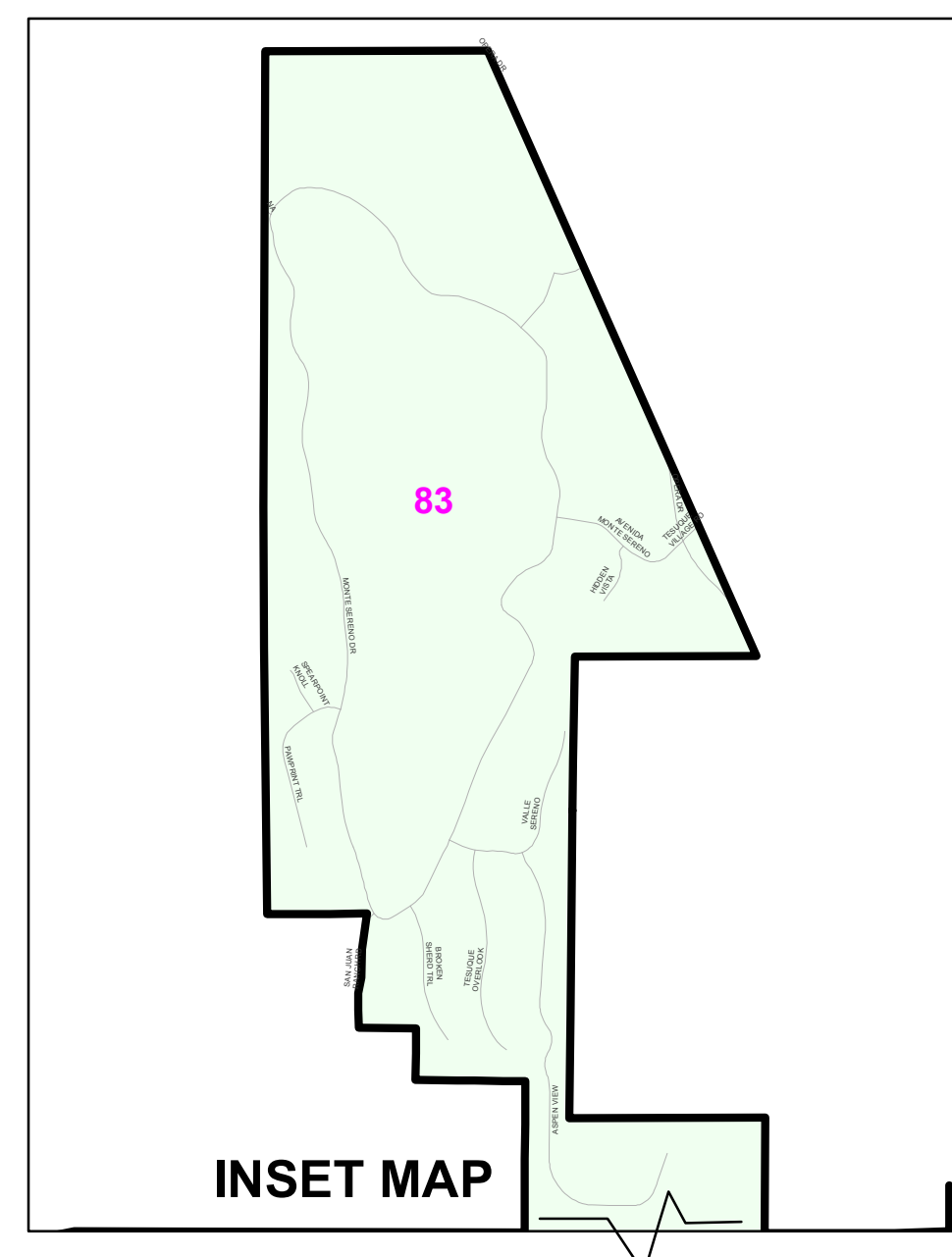




# Voter Districts and Precincts Santa Fe, New Mexico

- City Council District Boundaries
- Precinct Boundaries
- Roads
- Right-of-Way



Prepared For: City Clerk's Office  
Date: January 2014  
ITT/GIS City of Santa Fe  
200 Lincoln Ave., P.O. Box 909  
Santa Fe, NM 87504-0909  
Phone: (505)955-6490 Email: [gis@santafenm.gov](mailto:gis@santafenm.gov)  
Prepared By: ITT/GIS LPP  
Coordinate System:  
NAD 1983 State Plane New Mexico Central FIPS 3002 Feet  
Datum: North American 1983  
Disclaimer: This information is for reference only. The City of Santa Fe assumes no liability for errors associated with the use of this data. Users are solely responsible for confirming data accuracy when necessary. Illustrative purposes only.